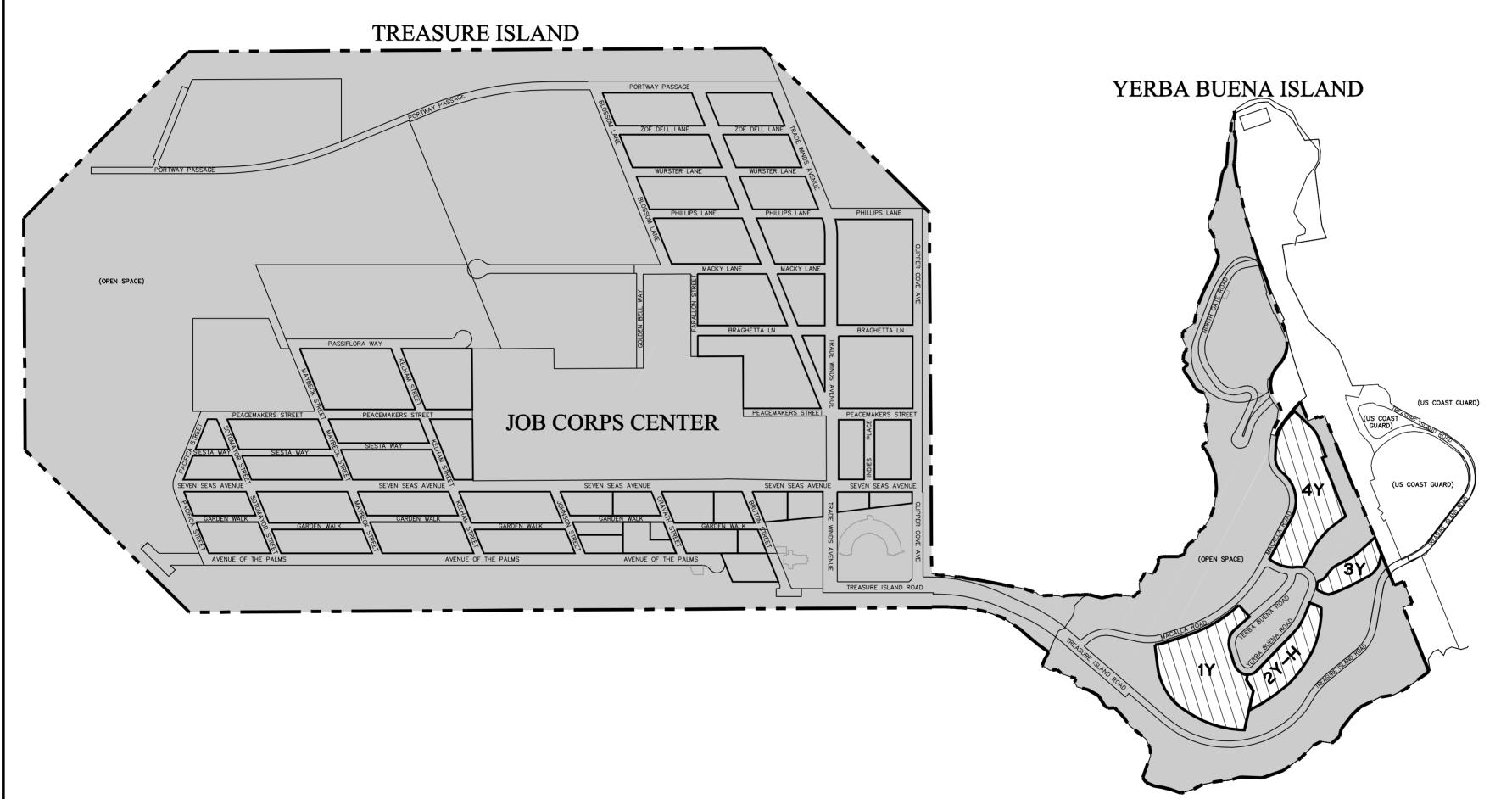
PROPOSED BOUNDARIES OF CITY AND COUNTY OF SAN FRANCISCO COMMUNITY FACILITIES DISTRICT NO. 2016-1 (TREASURE ISLAND) COUNTY OF SAN FRANCISCO, STATE OF CALIFORNIA



Prepared by: BkF Engineers (1) Filed in the office of the Clerk of the Board of Supervisors of the City and County of San Francisco this ____ day of _____, 20___.

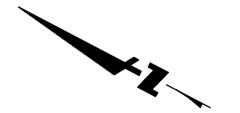
(Clerk of the Board of Supervisors)

(2) I hereby certify that the within map showing proposed boundaries of the City and County of San Francisco Community Facilities District No. 2016-1 (Treasure Island), City and County of San Francisco, State of California, was approved by the Board of Supervisors of the City and County of San Francisco, at a regular meeting thereof, held on the _____ day of _____, 20__, by its Resolution No.

(Clerk of the Board of Supervisors)

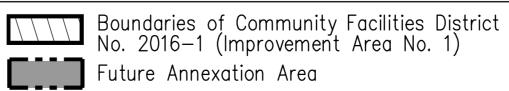
(3) Filed this _____ day of _____, 20__, at the hour of __ o'clock __.m., in Book _____ of Maps of Assessment and Community Facilities Districts at page _____, in the office of the Assessor-Recorder in the City and County of San Francisco, State of California.

(Assessor-Recorder of the City and County of San Francisco)



Assessor's Parcel Number of Property in	
Improvement Area No. 1	
Developable	Assessor's
Parcel	Parcel Number(s)
1Y	8948/001
2Y-H	8949/001
3Y	8952/001
4Y	8954/001

LEGEND



Reference is hereby made to the maps maintained by the Office of the Assessor-Recorded of the City and County of San Francisco for an exact description of the lines and dimensions of each lot and parcel.



PROPOSED BOUNDARIES OF CITY AND COUNTY OF SAN FRANCISCO INFRASTRUCTURE AND REVITALIZATION FINANCING DISTRICT NO.1 (TREASURE ISLAND PUBLIC INFRASTRUCTURE)

